


Domestic group projects

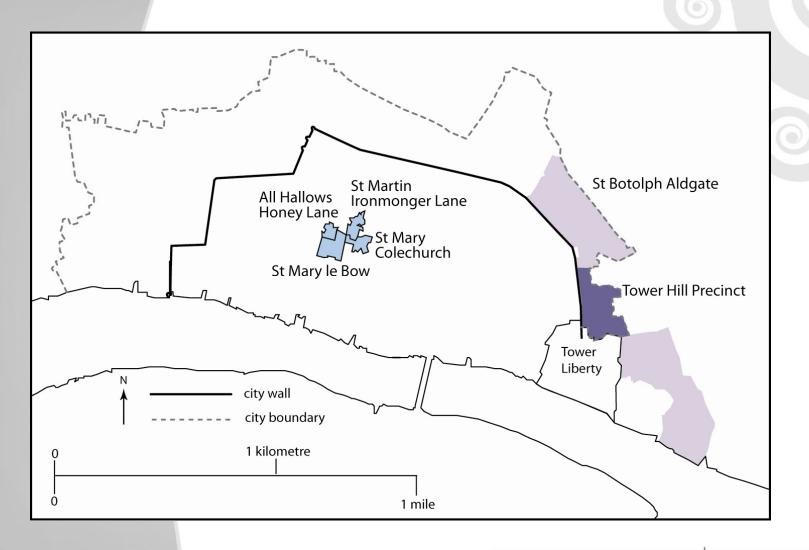
- People in place: families, households and housing in London, 1550-1720 (2003-2006, AHRC)
- Housing environments and health in London, 1550-1720 (2006-2008, Wellcome Trust)
- Life in the suburbs: health, domesticity and status in early modern London (2008-2011, ESRC)

http://www.history.ac.uk/cmh/projects.html

Centre for Metropolitan History, Birkbeck and the Cambridge Group for the History of Population and Social Structure

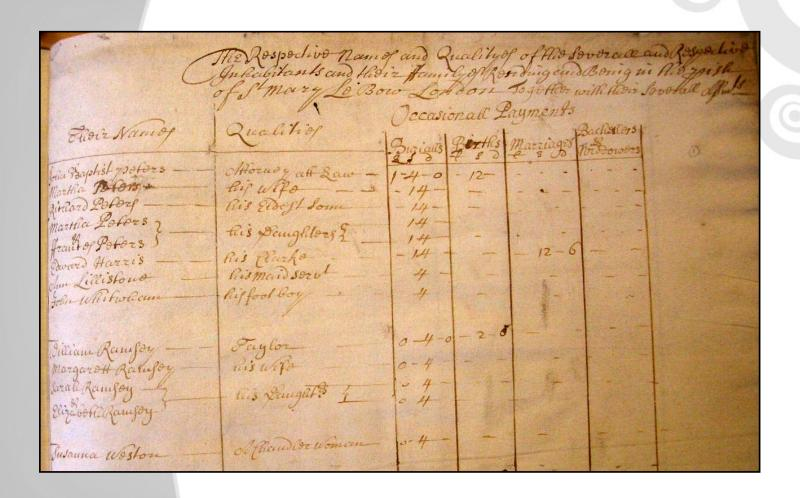


The Cheapside and Aldgate study areas



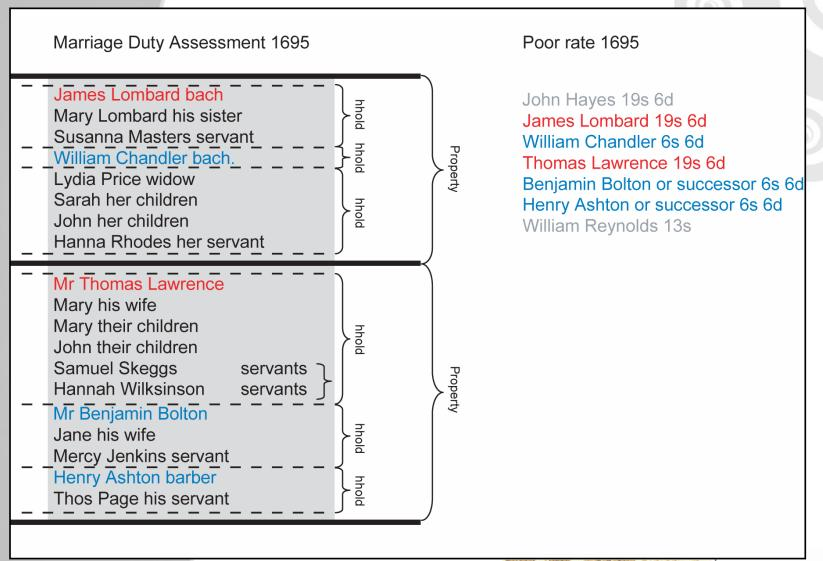


The Marriage Duty Assessment






Properties and households, St Mary Colechurch 1695



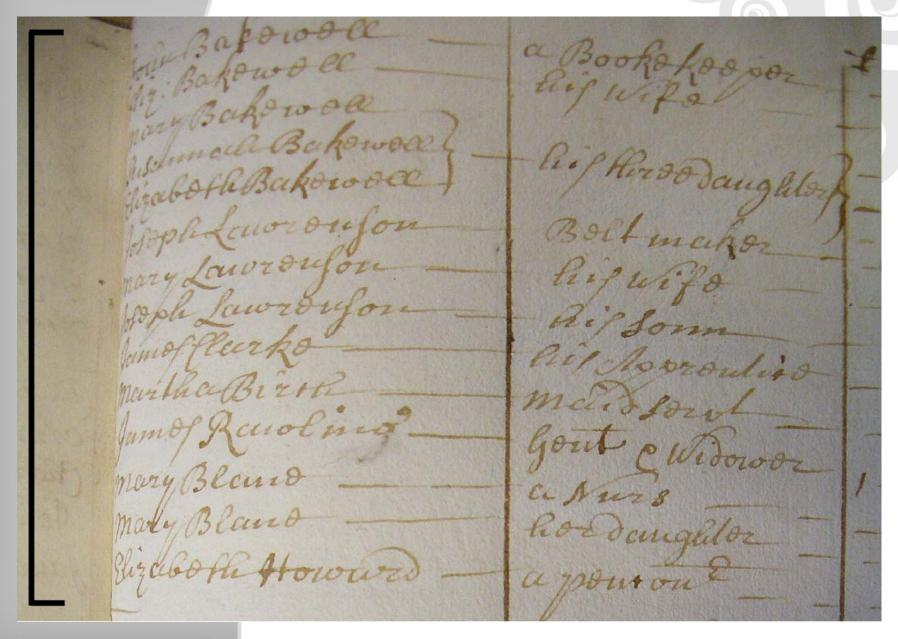


Marriage Duty Assessment: housefuls

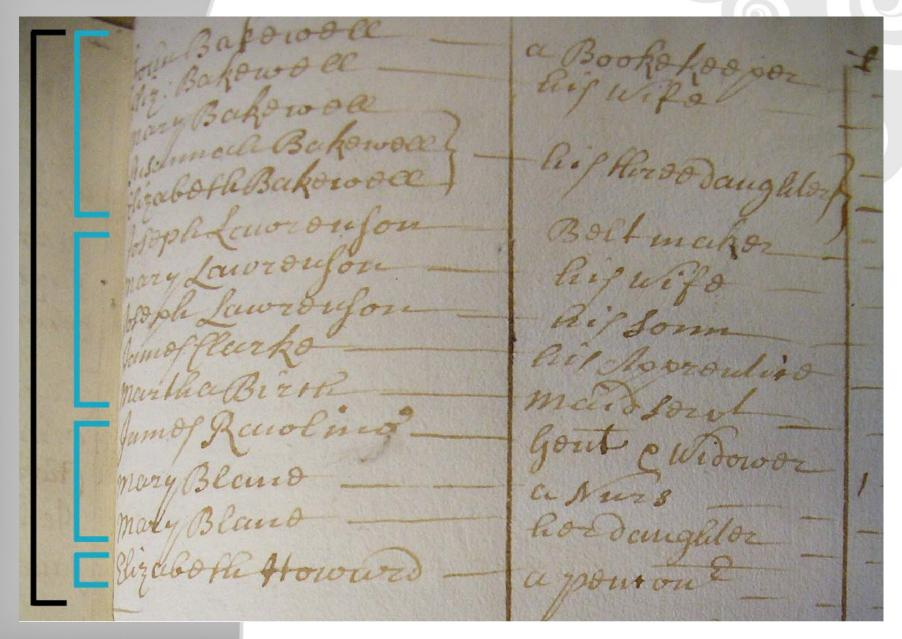


Life in the Suburbs

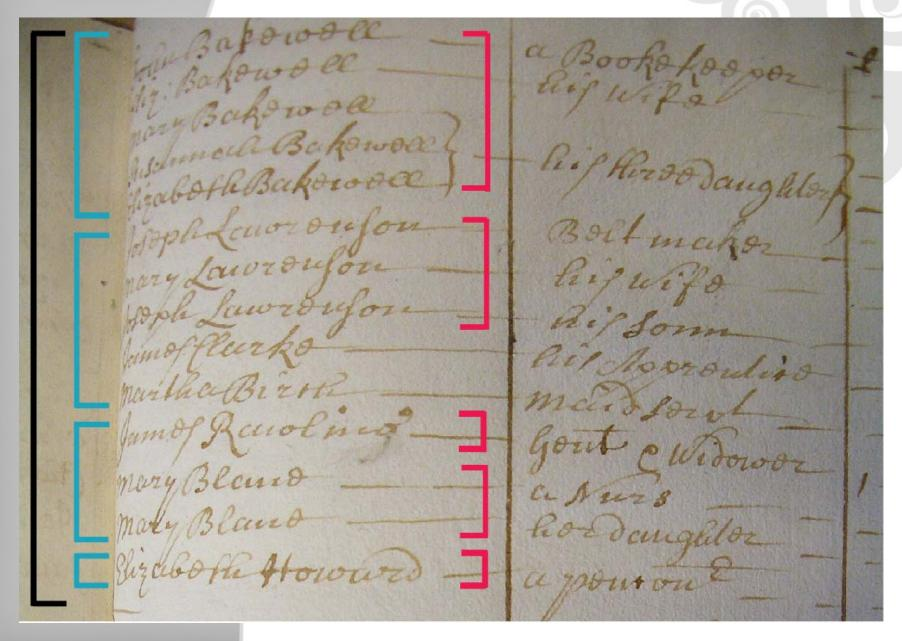
Marriage Duty Assessment: housefuls



Marriage Duty Assessment: households



Marriage Duty Assessment: families



Domestic units, 1695

Area	Total population	Total housefuls	Total households	Total families
Cheapside sample	1478	225	429	436
Tower Hill precinct (St Botolph Aldgate)	2082	465	808	808

Number of domestic groups in Cheapside and Aldgate, 1695

Area	Mean houseful size (mean number of cohabitants within a single property)	Mean household size	Mean family size
Cheapside sample	6.6	3.4	2.3
Tower Hill precinct	4.5	2.5	2.3
Glass' London sample	London sample 7.5		-
Laslett's London sample	5.75	-	-
Laslett's non-London sample	4.7	-	-


Mean number of property occupants, and mean household and family sizes in Cheapside and Aldgate (and elsewhere in London), 1695



Cohabiting households, 1695

	Mean number of households per property	Number of households within properties	Number of properties	% of all properties
		1	123	54.7%
Channeida campla	1.9	2	58	25.8%
Cheapside sample	1.9	3	21	9.3%
		4 or more	23	10.2%
		1	250	53.8%
Tower Hill precinct (Aldgate)	1.7	2	128	27.5%
	1.7	3	57	12.3%
		4 or more	30	6.5%

Number of distinct households cohabiting in Cheapside and Aldgate, 1695



Lodgers, 1695

	Total number of lodging households	Lodging households as % of all households	Average size of lodging household	Average size of non- lodging household	Total number of lodging families	Lodging families as % of all families	Average size of lodging family	Average size of non- lodging family
Cheapside sample	47	11%	2.2	3.5	47	10.8%	1.5	2.3
Tower Hill precinct (Aldgate)	82	10.1%	1.5	2.7	82	10.1%	1.3	2.4

Lodging households and families in Cheapside and Aldgate, 1695

	Total number of lodgers	Lodgers as % of total population	Number of properties with at least one lodger	% of properties with at least one lodger	Mean number of lodgers in those properties with any lodgers
Cheapside sample	76	5.1%	30	13.3%	2.5
Tower Hill precinct (Aldgate)	116	5.6%	64	13.8%	1.9

Lodgers in Cheapside and Aldgate, 1695

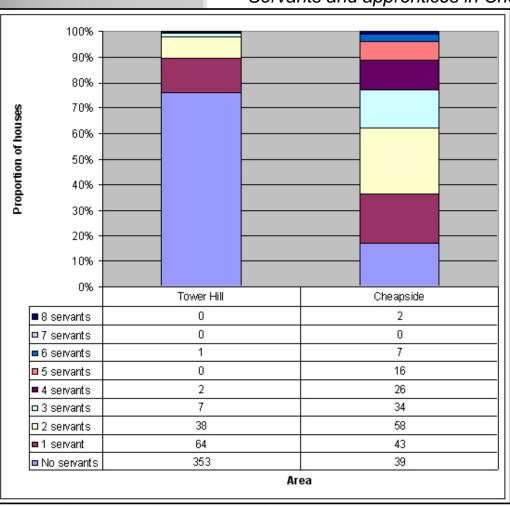
	Lodgers living as household or family groups			Lodgers living as singletons		Lodgers living as singletons with servants		
	Number of groups	Total number of lodgers	% of all lodgers	Total number of lodgers	% of all lodgers	Number of groups	Total number of lodgers	% of all lodgers
Cheapside sample	16	43	56.6%	29	38.2%	2	4	5.3%
Tower Hill precinct (Aldgate)	19	49	42.2%	63	54.3%	2	4	3.4%

Lodgers as domestic groups and singletons in Cheapside and Aldgate, 1695

Servants and apprentices, 1695

	Total number of servants/apprentices	% of population	Mean servants/apprentices per house
Cheapside sample	503	34%	2.2
Tower Hill precinct (Aldgate)	175	8.4%	0.4

Servants and apprentices in Cheapside and Aldgate, 1695




Numbers of servants inhabiting houses in Cheapside and Aldgate, 1695



Extended families, 1695

Area	Total families	Extended	d families	Three generation families		
		Definite	Definite + possible	Definite	Definite + possible	
Cheapside sample	436	14	40	1	4	
% of all Cheapside families		3.2%	9.2%	0.2%	0.9%	
Tower Hill precinct (Aldgate)	808	42	42	1	13	
% of all Aldgate families		5.2%	5.2%	0.1%	1.6%	

Extended and three generation families in Cheapside and Aldgate, 1695




Marital status, 1695

	Number of married couples in the property					
	0	1	2	3	4	
Cheapside sample	22.7%	67.6%	8%	0.9%	0.9%	
Tower Hill precinct (Aldgate)	23.2%	67.5%	8.2%	0.9%	0.2%	

Proportion of properties accommodating married couples in Cheapside and Aldgate, 1695

		Bachelor	Married	Widow/er	Spinster	Single/unknown
Cheapside	Cheapside Including servants		34.5%	4.6%	1.5%	51.7%
sample		17.8%	55.1%	11.1%	4.2%	11.8%
Tower Hill	Including servants	2.4%	55.2%	1.5%	0%	40.9%
precinct (Aldgate)	Excluding servants	5.7%	78.4%	3.3%	0%	12.6%

Proportion of the adult population by marital status in Cheapside and Aldgate, 1695



Children, 1695

	Total number of hildren	% of population	Mean children per property having any children	Mean children per family having any children	% of properties with no children	% of families with no children
Cheapside sample	299	20.2%	2.2	1.9	39.6%	64.2%
Tower Hill precinct (Aldgate)	613	29.4%	2	1.9	34.2%	60.3%

Children in Cheapside and Aldgate, 1695

	% of those families with any children which are headed by a single parent
Cheapside sample	23.1%
Tower Hill precinct (Aldgate)	21.8%

Single parent families in Cheapside and Aldgate, 1695



'Wealth', 1695

	Lone householders (without servants) as % of all households	Lone householders (employing servants) as % of all households	
Cheapside sample	33.6%	8.6%	
Tower Hill precinct (Aldgate)	36.8%	1.6%	

Lone householders in Cheapside and Aldgate, 1695

	% of properties housing one or more bachelors	% of total households hosting any bachelors	% of households hosting any bachelors whose head is assessed at £600	% of bachelors worth £600	Bachelors as % of total population (excluding children, servants and apprentices)
Cheapside sample	29.8%	18.2%	60.3%	38.5%	17.87%
Tower Hill precinct (St Botolph Aldgate)	6.7%	4.2%	8.8%	8.6%	5.7%

Bachelors in Cheapside and Aldgate, 1695

	% of households headed by £600+ householder	% of dwellings housing more than one household with differing status ratings
Cheapside sample	33.8%	51.6%
Tower Hill precinct (Aldgate)	4%	6.9%

	Status rating	Lodgers as % of total adult population	% of lodgers
Cheapside sample	Basic	11.6%	92.6%
	£600+	0.9%	7.4%
Tower Hill precinct	Basic	18.2%	99.1%
(Aldgate)	£600+	0.2%	0.9%

Wealth and status in Cheapside and Aldgate, 1695

Lodgers and their wealth in Cheapside and Aldgate, 1695

Life in the Suburbs

http://sas-space.sas.ac.uk/dspace/handle/10065/1756/browse-title

'Oxford Dayschool 22/11/08'

People in Place

http://sas-space.sas.ac.uk/dspace/handle/10065/97/browse-title

